AREAS	SITE STATISTICS

GROUND FLOOR	2914.97 ft <sup>2</sup>	270.81 m <sup>2</sup>	ZONING	C4			
SECOND FLOOR	3586.21 ft <sup>2</sup>	333.17 m²		ALLC	<u> WANCE</u>	PROVIDED	
THIRD FLOOR	1798.65 ft²	167.10 m <sup>2</sup>	MIN. LOT AREA	10	00.00 m²	1021.90 m²	
	0500 04 542	000.472	MIN. LOT FROM	ITAGE	30.00 m	20.27 m	EXISTING
BUILDING AREA	3586.21 ft <sup>2</sup>	333.17 m <sup>2</sup>	MIN. FRONT YA	ARD	6.00 m	7.50 m	
GROSS FLOOR AREA	7257.23 ft <sup>2</sup>	674.22 m²	MIN. REAR YAF	RD	7.50 m	13.12 m	
COMM. UNIT 1	1067.64 ft²	99.19 m²	MIN. SIDE NOR	TH	0.00 m	1.57 m	
COMM. UNIT 2	1064.02 ft²	98.85 m²	MIN. SIDE SOU	TH	9.00 m	7.50 m	
RESID. UNIT 1	909.88 ft²	84.53 m²	MAX. LOT COV	ERAGE	40.00 %	32.60 %	
RESID. UNIT 2	652.88 ft²	60.64 m²	MIN. LANDSCA	PE AREA	10.00 %	13.71 %	
RESID. UNIT 3	909.88 ft²	84.53 m²	MAX. BLDG HE	IGHT	15.00 m	10.95 m	
RESID. UNIT 4	912.05 ft <sup>2</sup>	84.73 m²	PARKING SPAC - 5 RESIDENT		11 spaces	10 spa	ces
RESID. UNIT 5	912.05 ft <sup>2</sup>	84.73 m²	- 6 COMMERO				
COMMON AREAS	787.58 ft²	73.17 m <sup>2</sup>	ACCESIBLE PA SPACES	RKING	1 space	1 spa	ce

LOT FRONTAGE       30.00 m       20.27 m       EXISTING         FRONT YARD       6.00 m       7.50 m       13.12 m         REAR YARD       7.50 m       13.12 m         SIDE NORTH       0.00 m       1.57 m         SIDE SOUTH       9.00 m       7.50 m         LOT COVERAGE       40.00 %       32.60 %         LANDSCAPE AREA       10.00 %       13.71 %         BLDG HEIGHT       15.00 m       10.95 m	
REAR YARD 7.50 m 13.12 m  SIDE NORTH 0.00 m 1.57 m  SIDE SOUTH 9.00 m 7.50 m  LOT COVERAGE 40.00 % 32.60 %  LANDSCAPE AREA 10.00 % 13.71 %	
SIDE NORTH       0.00 m       1.57 m         SIDE SOUTH       9.00 m       7.50 m         LOT COVERAGE       40.00 %       32.60 %         LANDSCAPE AREA       10.00 %       13.71 %	
SIDE SOUTH       9.00 m       7.50 m         LOT COVERAGE       40.00 %       32.60 %         LANDSCAPE AREA       10.00 %       13.71 %	
LOT COVERAGE 40.00 % 32.60 % LANDSCAPE AREA 10.00 % 13.71 %	
LANDSCAPE AREA 10.00 % 13.71 %	
. BLDG HEIGHT 15.00 m 10.95 m	
KING SPACES 11 spaces 10 spaces RESIDENTIAL COMMERCIAL	
ESIBLE PARKING 1 space 1 space CES	

APPROVAL STAMP

No.	Issue/Revision	Date
1	SITE PLAN APPROVAL	JUL 15 20
2	SITE PLAN APPROVAL	NOV 02 20
3	SITE PLAN APPROVAL	DEC 23 20
		·
		·

WESTSMITH DESIGN
www.westsmithdesign.com
Douglas E. Smith, C.E.T. (BCIN 105709) 104 Katherine Street Collingwood ON L9Y 3R5 705-351-1360 doug@westsmithdesign.com REGISTERED BCIN 106658

OAKWOOD BUILDING
32 OAK STREET
COLLINGWOOD ON

L9Y 2X6

1927

DATA SHEET

Drawn By	DES	Designed E	DES
Scale	NTS	Date	DEC 13 2019

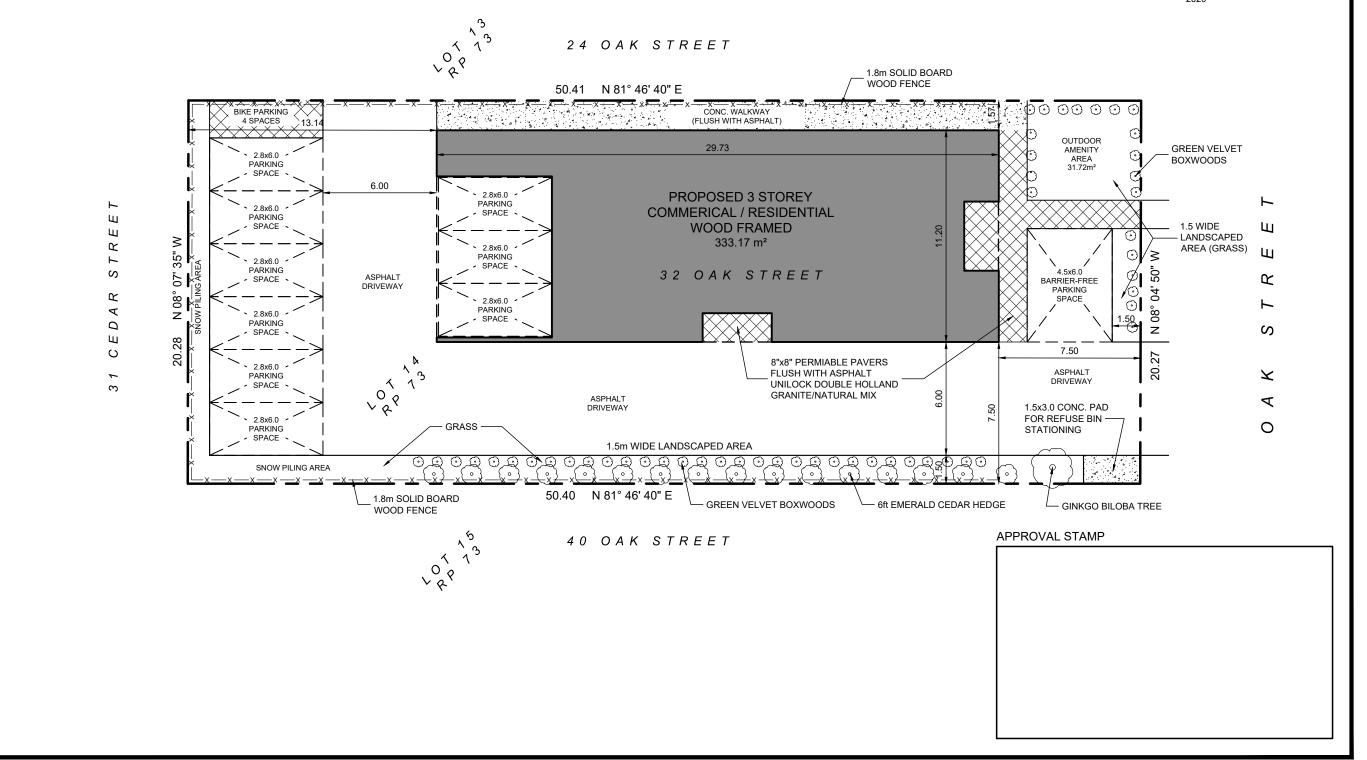
### 32 OAK STREET COLLINGWOOD ON L9Y 1B2



LOT 14
WEST OF OAK STREET
REGISTERED PLAN 73
TOWN OF COLLINGWOOD
COUNTY OF SIMCOE

LOT AREA = 1021.90 m<sup>2</sup> = 0.102 ha

SITE PLAN DRAWN WITH INFORMATION FROM SURVEY BY ZUBEK, EMO, PATTEN & THOMSEN LTD. OLS



No.	Issue/Revision	Date
1	ZONING REVIEW	JAN 10 20
2	DESIGN REVIEW	MAR 01 20
3	DESIGN REVIEW	MAR 20 20
4	SITE PLAN CONTROL	APR 27 20
5	SITE PLAN APPROVAL	JUL 15 20
6	SITE PLAN APPROVAL	NOV 02 20
7	SITE PLAN APPROVAL	DEC 23 20



www.westsmithdesign.com
Douglas E. Smith, C.E.T. (BCIN 105709)
104 Katherine Street Collingwood ON L9Y 3R5
705-351-1360 doug@westsmithdesign.com
REGISTERED BCIN 106658

DRAWINGS MUST BE SIGNED AND DATED IN ORDER TO BE ISS FOR BUILDING PERMIT, ROOF TRUSS DESIGN OR CONSTRUCT

DEC 23 20

Project Nan

OAKWOOD BUILDING

1927

32 OAK STREET COLLINGWOOD ON L9Y 2X6

ct Number

ng Title

SITE PLAN

Irawn By	DES	Designed By	DES
cale	1:200 metric	Date DEC	13 2019

wing Number

#### LIGHTING LEGEND



EXTERIOR DOWNWARD LIGHTING
"ORTECH" LED SLIM LIGHTS
MODEL DISC3GIM
1.50m DIA. LIGHT COVERAGE



EXTERIOR GROUND LIGHTING
"LIV LOW DARK" LED BOLLARD LIGHTS
HEIGHT = 0.372m HIGH
1.00m DIA. LIGHT COVERAGE



#### 32 OAK STREET COLLINGWOOD ON L9Y 1B2

LOT 14
WEST OF OAK STREET
REGISTERED PLAN 73
TOWN OF COLLINGWOOD
COUNTY OF SIMCOE

LOT AREA = 1021.90 m<sup>2</sup> = 0.102 ha

SITE PLAN DRAWN WITH INFORMATION FROM SURVEY BY ZUBEK, EMO, PATTEN & THOMSEN LTD. OLS 2020

24 OAK STREET

 $\alpha$ 

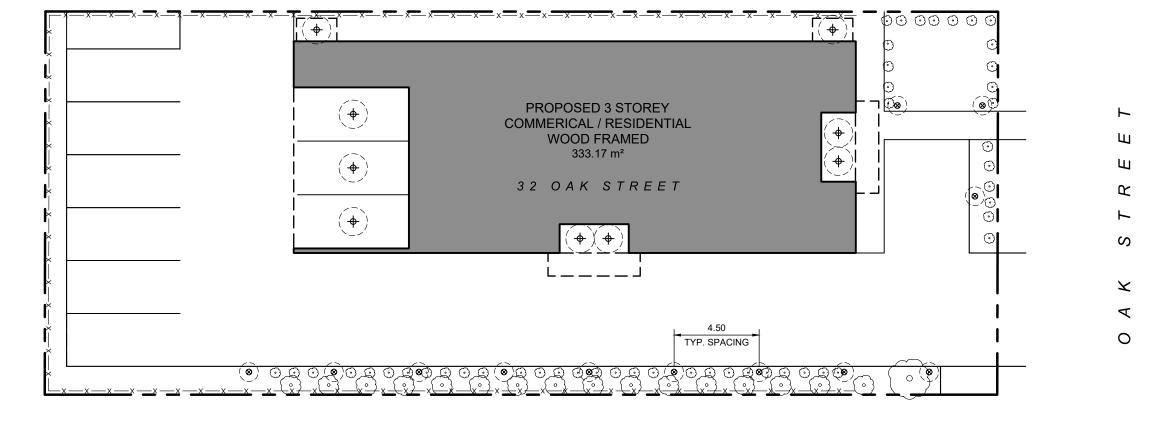
S

 $\alpha$ 


V

Q

 $\circ$ 



40 OAK STREET





# WESTSMITH

www.westsmithdesign.com
Douglas E. Smith, C.E.T. (BCIN 105709)
104 Katherine Street Collingwood ON L9Y 3R5
705-351-1360 doug@westsmithdesign.com
REGISTERED BCIN 106658

LUW

WINGS MUST BE SIGNED AND DATED IN ORDER TO BE ISSUED
BUILDING PERMIT, ROOF TRUSS DESIGN OR CONSTRUCTION

DEC 23 20

Project Nam

OAKWOOD BUILDING

32 OAK STREET COLLINGWOOD ON L9Y 2X6

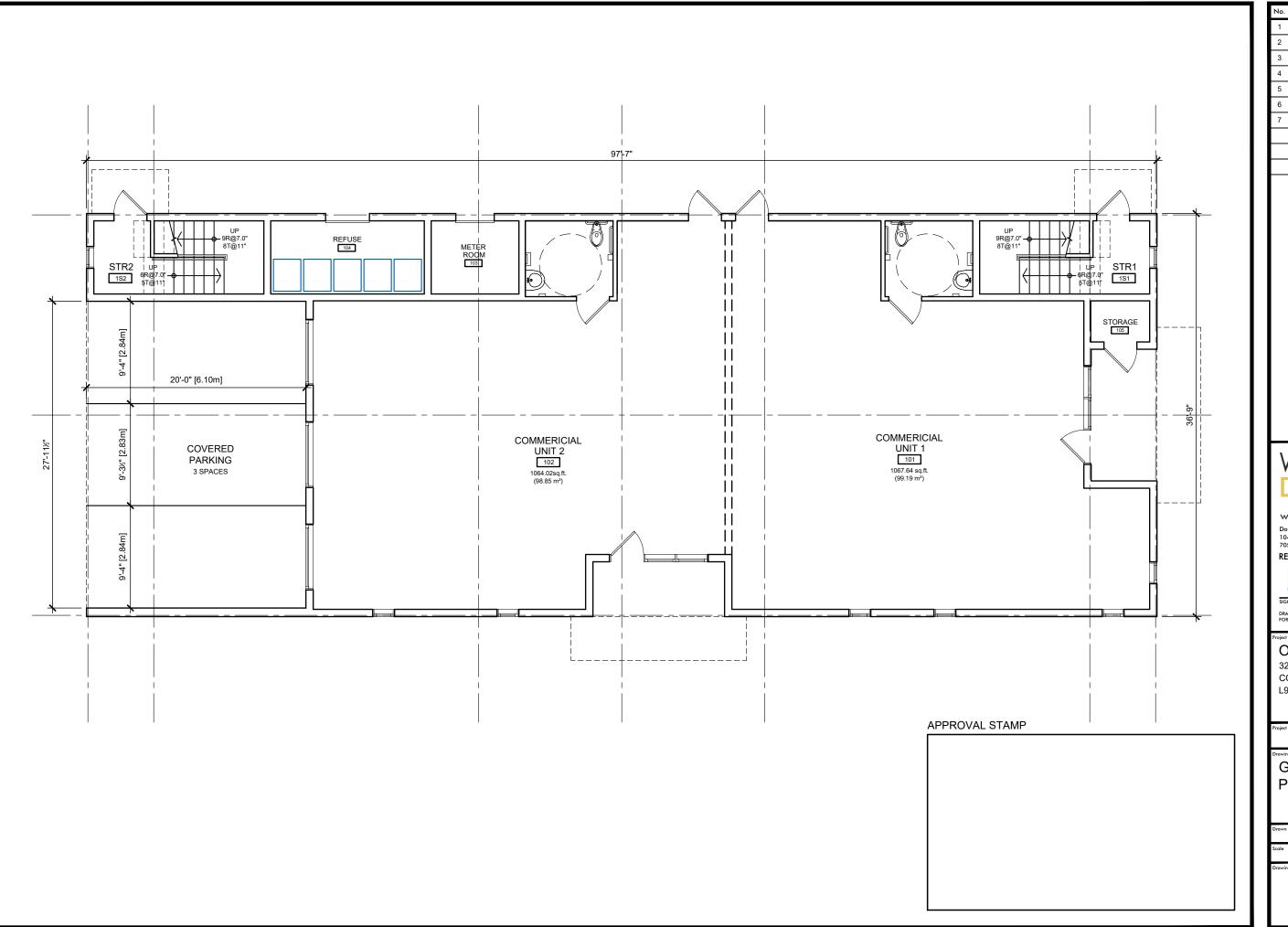
ject Number 1927

Drawing Title

PHOTOMETRIC SITE PLAN

Drawn By	DES	Designed By	DES
Scale	1:200 metric	Date DEC	13 2019

awing Number



No.	Issue/Revision	Date
1	ZONING REVIEW	JAN 10 20
2	DESIGN REVIEW	MAR 01 20
3	DESIGN REVIEW	MAR 20 20
4	SITE PLAN CONTROL	APR 27 20
5	SITE PLAN APPROVAL	JUL 15 20
6	SITE PLAN APPROVAL	NOV 02 20
7	SITE PLAN APPROVAL	DEC 23 20



# WESTSMITH

www.westsmithdesign.com
Douglas E. Smith, C.E.T. (BCIN 105709)
104 Katherine Street Collingwood ON L9Y 3R5
705-351-1360 doug@westsmithdesign.com
REGISTERED BCIN 106658

NATURE

DEC 23 20
DATE

### OAKWOOD BUILDING

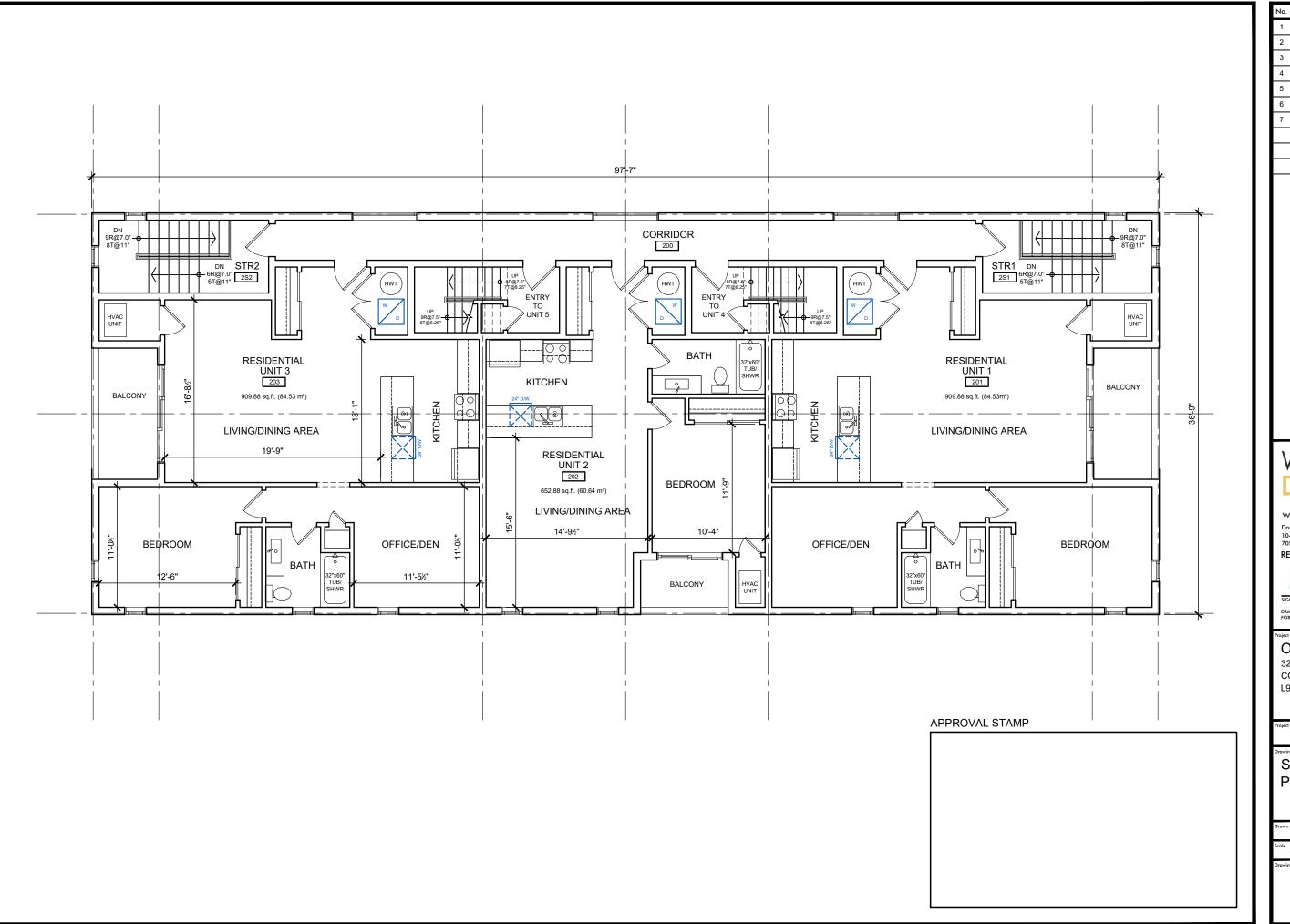
32 OAK STREET COLLINGWOOD ON L9Y 2X6

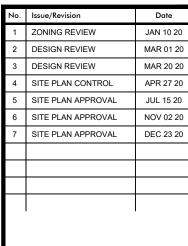
1927

GROUND FLOOR PLAN

Drawn By	DES	Designed B	у		DES
Scale	1/8" = 1'-0"	Date	DEC	13 2	2019

wing Number







## WESTSMITH DESIGN

www.westsmithdesign.com
Douglas E. Smith, C.E.T. (BCIN 105709)
104 Katherine Street Collingwood ON L9Y 3R5
705-351-1360 doug@westsmithdesign.com
REGISTERED BCIN 106658

DEC 23 20
DATE

AWINGS MUST BE SIGNED AND DATED IN ORDER TO BE ISS

oject Name

OAKWOOD BUILDING

32 OAK STREET COLLINGWOOD ON L9Y 2X6

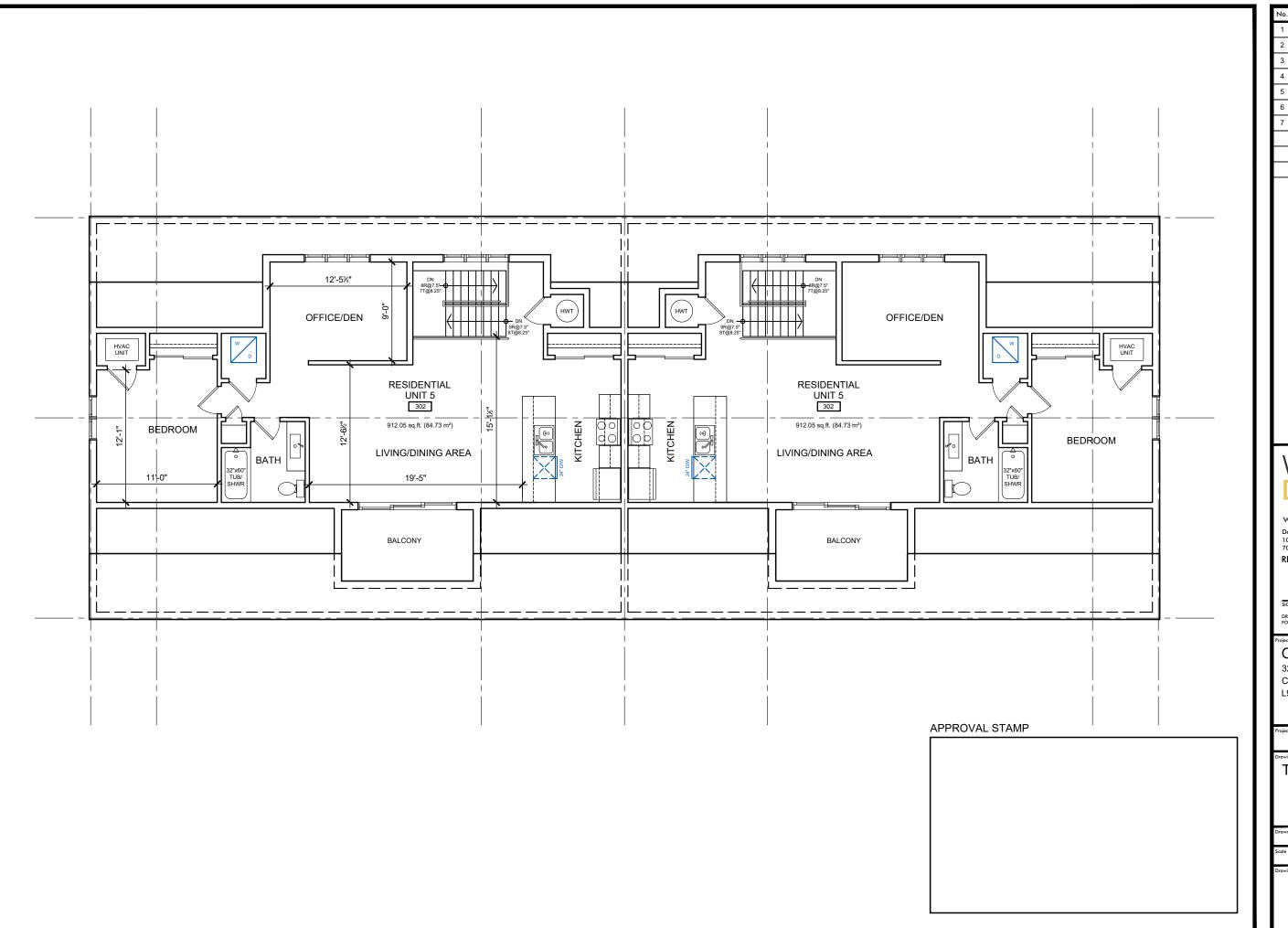
1927

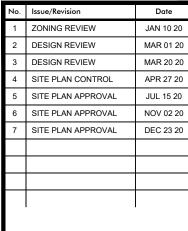
ı

SECOND FLOOR PLAN

Drawn By	DES	Designed By	DES
icale	1/8" = 1'-0"	Date DEC	13 2019

wing Number







### WESTSMITH DESIGN

www.westsmithdesign.com
Douglas E. Smith, C.E.T. (BCIN 105709)
104 Katherine Street Collingwood ON L9Y 3R5
705-351-1360 doug@westsmithdesign.com
REGISTERED BCIN 106658

DEC 23 20
DATE

R BUILDING PERMIT, ROOF TRUSS DESIGN O

Project Name

OAKWOOD BUILDING

32 OAK STREET COLLINGWOOD ON L9Y 2X6

lect Number

1927

THIRD FLOOR PLAN

Drawn By	DES	Designed By	DES
Scale	1/8" = 1'-0"	Date DEC	13 2019

wing Number



No.	Issue/Revision	Date
1	SITE PLAN APPROVAL	JUL 15 20
2	SITE PLAN APPROVAL	NOV 02 20
3	SITE PLAN APPROVAL	DEC 23 20



www.westsmithdesign.com
Douglas E. Smith, C.E.T. (BCIN 105709)
104 Katherine Street Collingwood ON L9Y 3R5
705-351-1360 doug@westsmithdesign.com
REGISTERED BCIN 106658

<del>M</del>

DEC 23 20

DRAWINGS MUST BE SIGNED AND I

Project Nar

OAKWOOD BUILDING

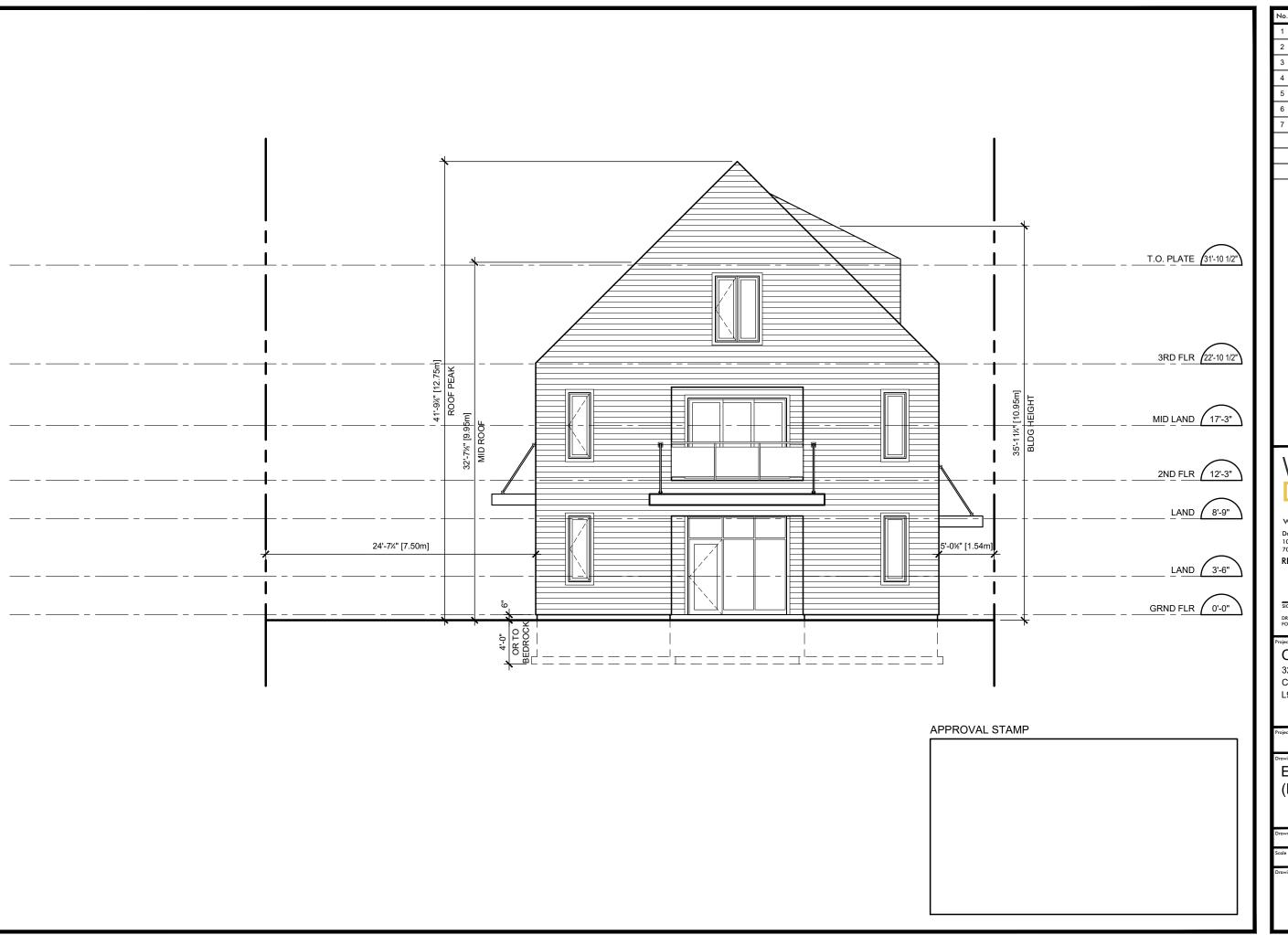
32 OAK STREET COLLINGWOOD ON L9Y 2X6

1927

FRONT ELEVATION MASS COMPARISON

Drawn By	DES	Designed E	Ву	DES
Scale	1/8" = 1'-0"	Date	DEC 13 2	2019

wing Number



No.	Issue/Revision	Date
1	ZONING REVIEW	JAN 10 20
2	DESIGN REVIEW	MAR 01 20
3	DESIGN REVIEW	MAR 20 20
4	SITE PLAN CONTROL	APR 27 20
5	SITE PLAN APPROVAL	JUL 15 20
6	SITE PLAN APPROVAL	NOV 02 20
7	SITE PLAN APPROVAL	DEC 23 20



www.westsmithdesign.com Douglas E. Smith, C.E.T. (BCIN 105709)
104 Katherine Street Collingwood ON L9Y 3R5
705-351-1360 doug@westsmithdesign.com
REGISTERED BCIN 106658

DEC 23 20

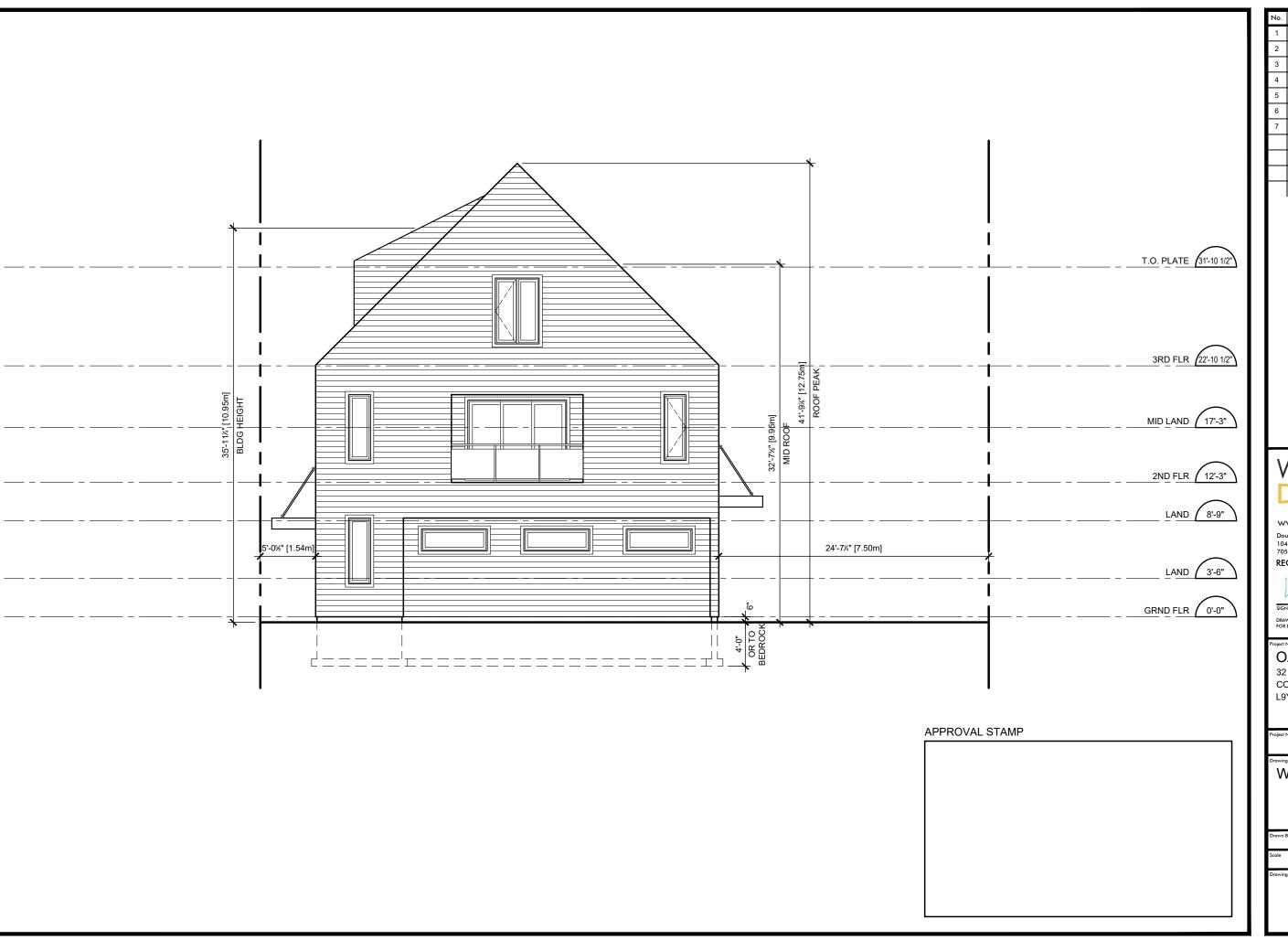
### OAKWOOD BUILDING

32 OAK STREET COLLINGWOOD ON L9Y 2X6

1927

**EAST ELEVATION** (FRONT - OAK ST.)

Drawn By	DES	Designed B	DES
Scale	1/8" = 1'-0"	Date	DEC 13 2019



No.	Issue/Revision	Date
1	ZONING REVIEW	JAN 10 20
2	DESIGN REVIEW	MAR 01 20
3	DESIGN REVIEW	MAR 20 20
4	SITE PLAN CONTROL	APR 27 20
5	SITE PLAN APPROVAL	JUL 15 20
6	SITE PLAN APPROVAL	NOV 02 20
7	SITE PLAN APPROVAL	DEC 23 20



www.westsmithdesign.com Douglas E. Smith, C.E.T. (BCIN 105709)
104 Katherine Street Collingwood ON L9Y 3R5
705-351-1360 doug@westsmithdesign.com
REGISTERED BCIN 106658

DEC 23 20

OAKWOOD BUILDING

32 OAK STREET COLLINGWOOD ON L9Y 2X6

1927

WEST ELEVATION

Drawn By	DES	Designed B	DES
Scale	1/8" = 1'-0"	Date	DEC 13 2019

